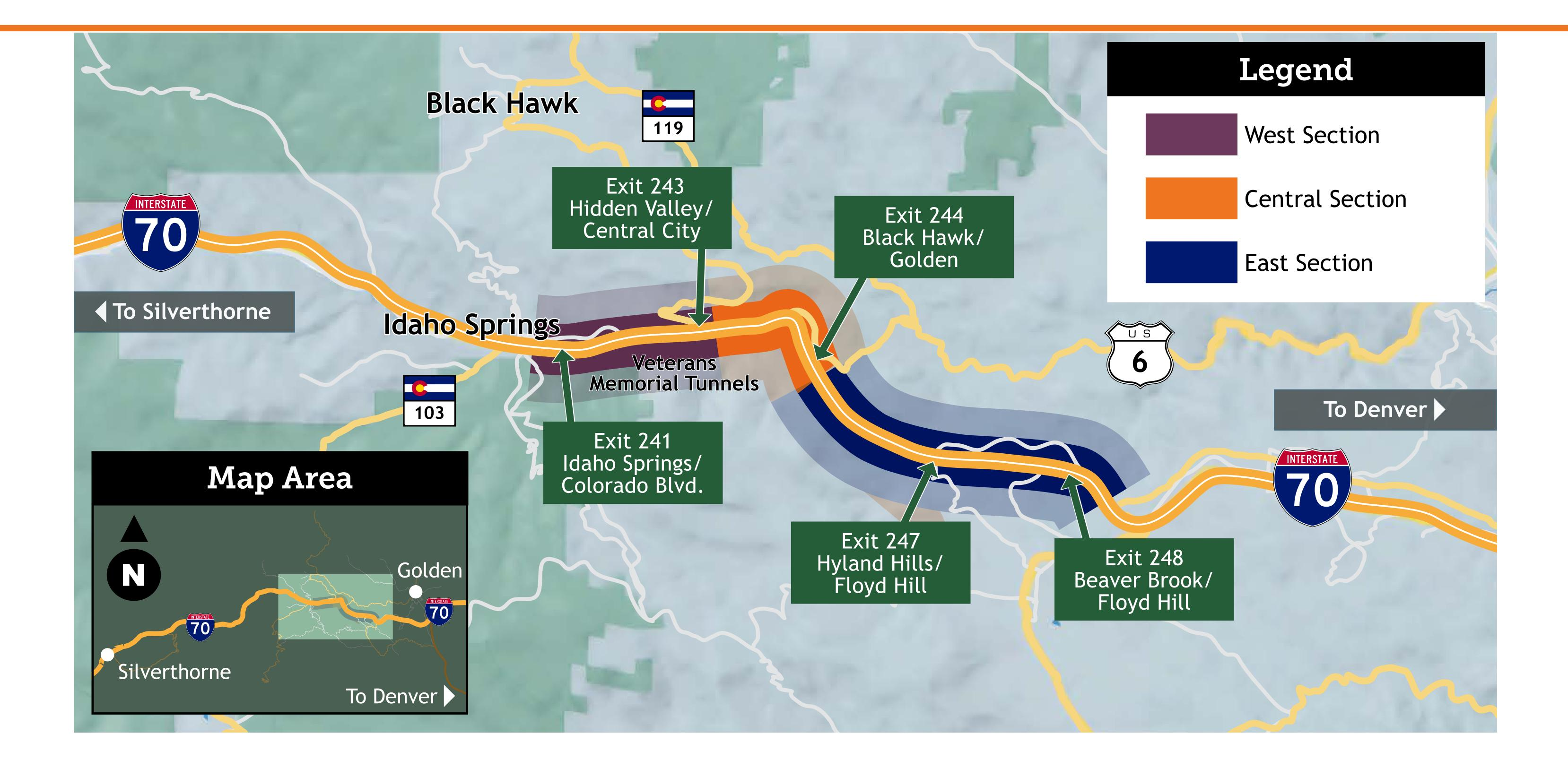


## Welcome

Tonight's meeting includes an overview of the project development process, information on Early Projects under way and an introduction to the main project construction. Schedule: 6-6:30 p.m. 6:30-7 p.m. 7-8 p.m.

## Sign-in and Open House Presentation Open House





## Geographic Sections of I-70 Floyd Hill Project

# Project Location



## Long and Unreliable Travel Times

Congestion negatively impacts local and state economies; decreases commuter, traveler and freight mobility; increases crashes and hinders emergency response. This project will address the bottleneck along I-70 at Floyd Hill and improve travel time reliability.

## **Aging Infrastructure**

The I-70 Floyd Hill bridge above Clear Creek needs to be replaced due to age, wear and tear, and heavy usage. This project will rebuild bridges to today's safety standards.



## Safety Concerns

The lack of a parallel route to I-70 between US 6 and Idaho Springs hinders emergency response times. This project will build a frontage road between US 6 and Hidden Valley/Central City Parkway and straighten curves to improve safety.





# Need for This Project






## Project features include:

- Adding a third westbound I-70 travel lane in this two-lane bottleneck. This new lane will be a full-time, tolled Express Lane.
- Constructing a missing two-mile section of the frontage road between US 6 and the Hidden Valley/Central City Parkway interchange.
- Adding an extended on-ramp from US 6 to eastbound I-70, giving trucks room to merge.
- Improving traffic flow and access at interchanges and intersections.
- Straighten curves on I-70 to improve safety and achieve a 55 mph design speed.

Rendering of future improvementson I-70 looking east from the bottom of Floyd Hill.



## Roadway Improvements





## Project features include:

- Improving the Clear Creek Greenway trail.
- Enhancing wildlife movements under bridges and along Clear Creek.
- Installing wildlife fencing to reduce wildlife-vehicle collisions.
- Monitoring air and water quality.
- Improving stream and riparian conditions for fish, wildlife, and recreational users.
- Providing noise mitigation for residential properties in eastern Idaho Springs.



Rendering of Clear Creek Greenway trail looking west beneath the new I-70 viaduct.

# Environmental and **Recreational Improvements**



## Throughout the development of this project, CDOT has engaged with a wide range of stakeholders including:

### Local Government Agencies

- Central City
- City of Black Hawk
- City of Idaho Springs
- Clear Creek County
- Gilpin County
- Jefferson County
- Town of Empire

### Federal, State and Local Agencies

- Colorado Department of Public Health and Environment
- Colorado Parks and Wildlife
- Denver Regional Council of Governments
- Federal Highway Administration
- US Army Corps of Engineers
- US Environmental Protection Agency
- US Fish and Wildlife Service
- US Forest Service

# Stakeholder Engagement

### Environmental and **Recreation Groups**

- Clear Creek Bikeway User Group
- Clear Creek County Open Space
- Clear Creek Greenway Authority
- Trout Unlimited
- Upper Clear Creek Watershed Group

### Community Organizations


- Clear Creek County School District
- Colorado Motor Carriers Association
- Emergency services and law enforcement representatives
- Floyd Hill Property **Owners** Association
- Saddleback Mountain Property Owners Association
- I-70 Coalition



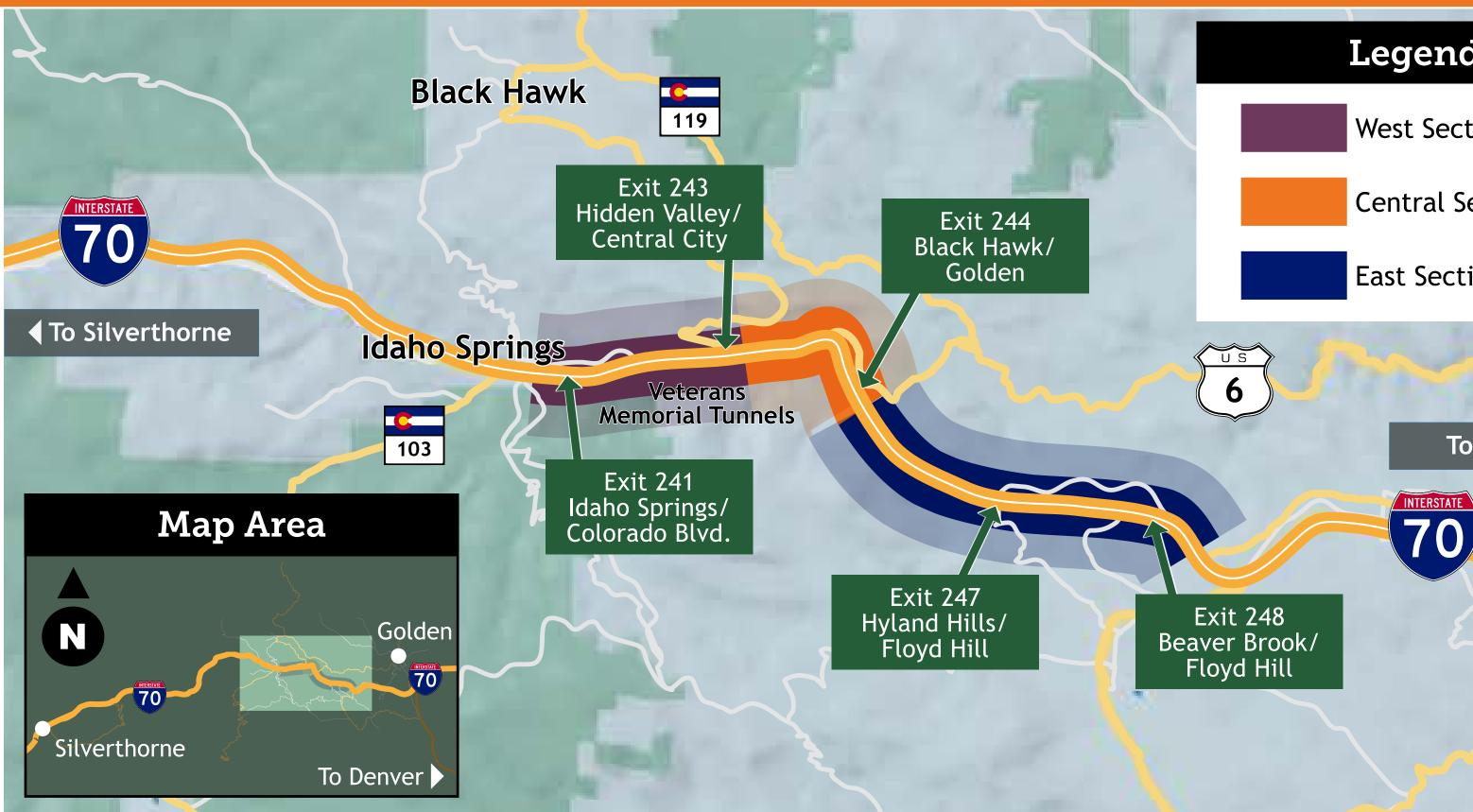
The project includes more than 100 mitigation commitments to minimize impacts to environmental resources and communities during construction, including:

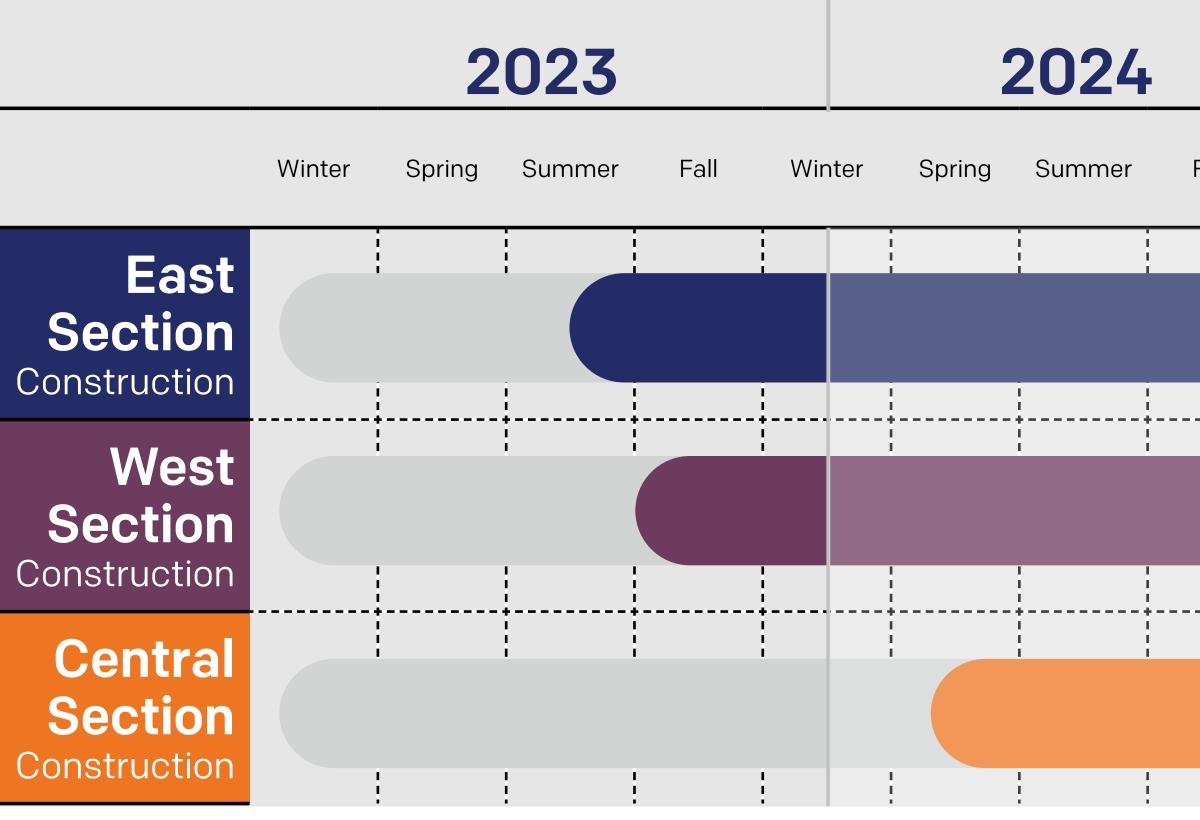
- Minimizing dust, stormwater runoff, noxious weeds, vehicle emissions, lighting, and disturbance of contaminated sites or hazardous materials.
- Protecting sensitive water and wetland resources, such as fencing, no-work zones, etc.
- Installing air quality monitors and tracking conditions during construction.
- Mitigating rockfall to protect construction workers and motorists, such as mesh, netting, etc.

# Environmental **Construction Mitigations**









			2025				2026			2	2027				2028			
Fall	Winter	Spring	Summer	Fall	Winte	r Spring	Summer	Fall	Winter	Spring	Summer	Fall	Winte	r Spring	Summer	Fall	Wint	ter
									i			i •		i i				
i						1					ļ			Ì		İ		
				1														

# Floyd Hill **Construction Timeline**

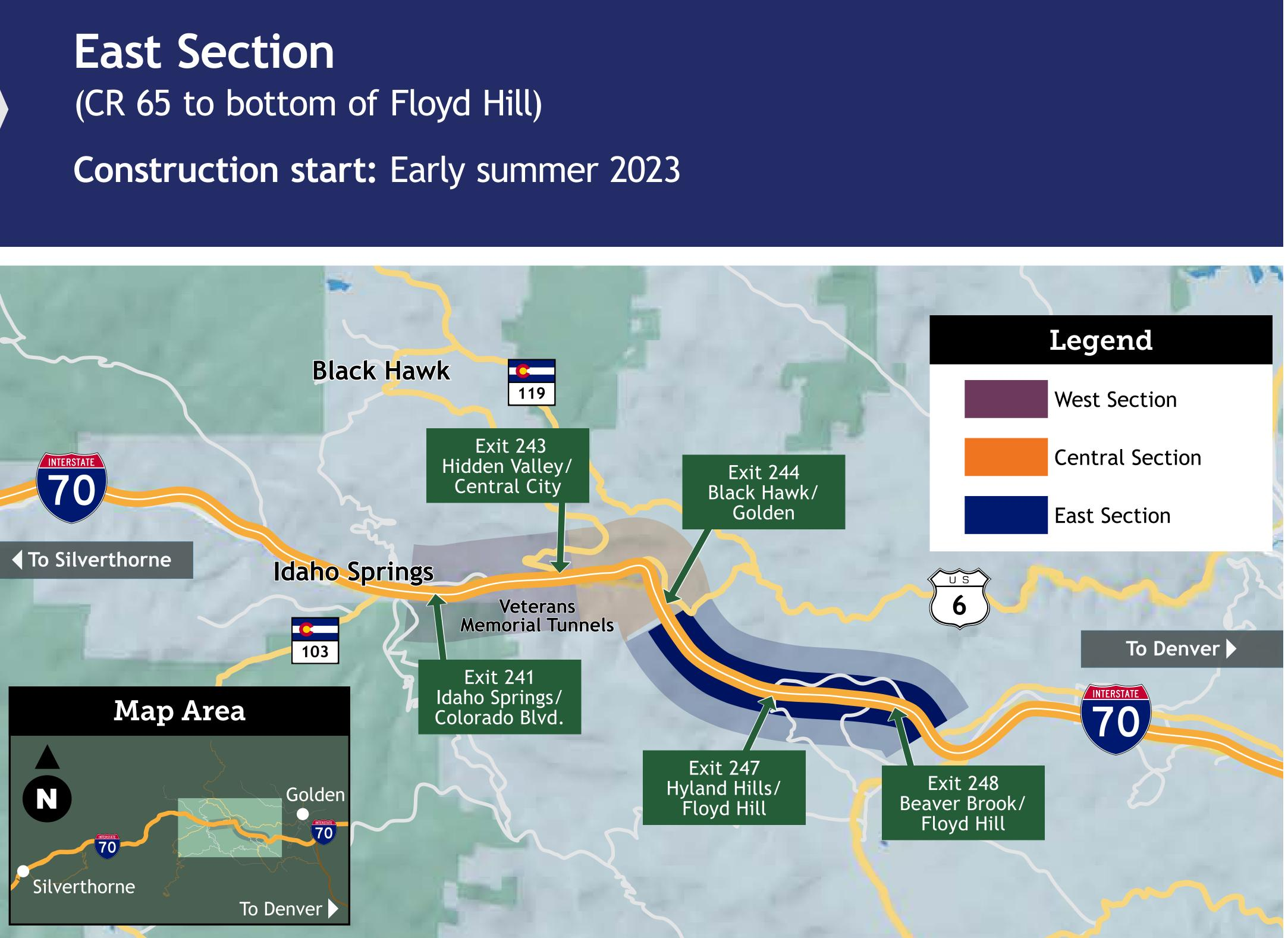
d
tion
Section
tion
2
o Denver 🕨



## **Overview:**

- Improve operations by adding an extended on-ramp from US 6 to eastbound I-70, giving trucks room to merge.
- Improve drainage and add water quality features.
- Build a third travel lane on westbound I-70 that will operate as a full-time, tolled Express Lane from the top of Floyd Hill to the Veterans Memorial Tunnels.
- Install wildlife fencing between Hyland Hills/Floyd Hill (Exit 247) and Soda Creek Road (east of Exit 248).

# East Section (CR 65 to bottom of Floyd Hill)



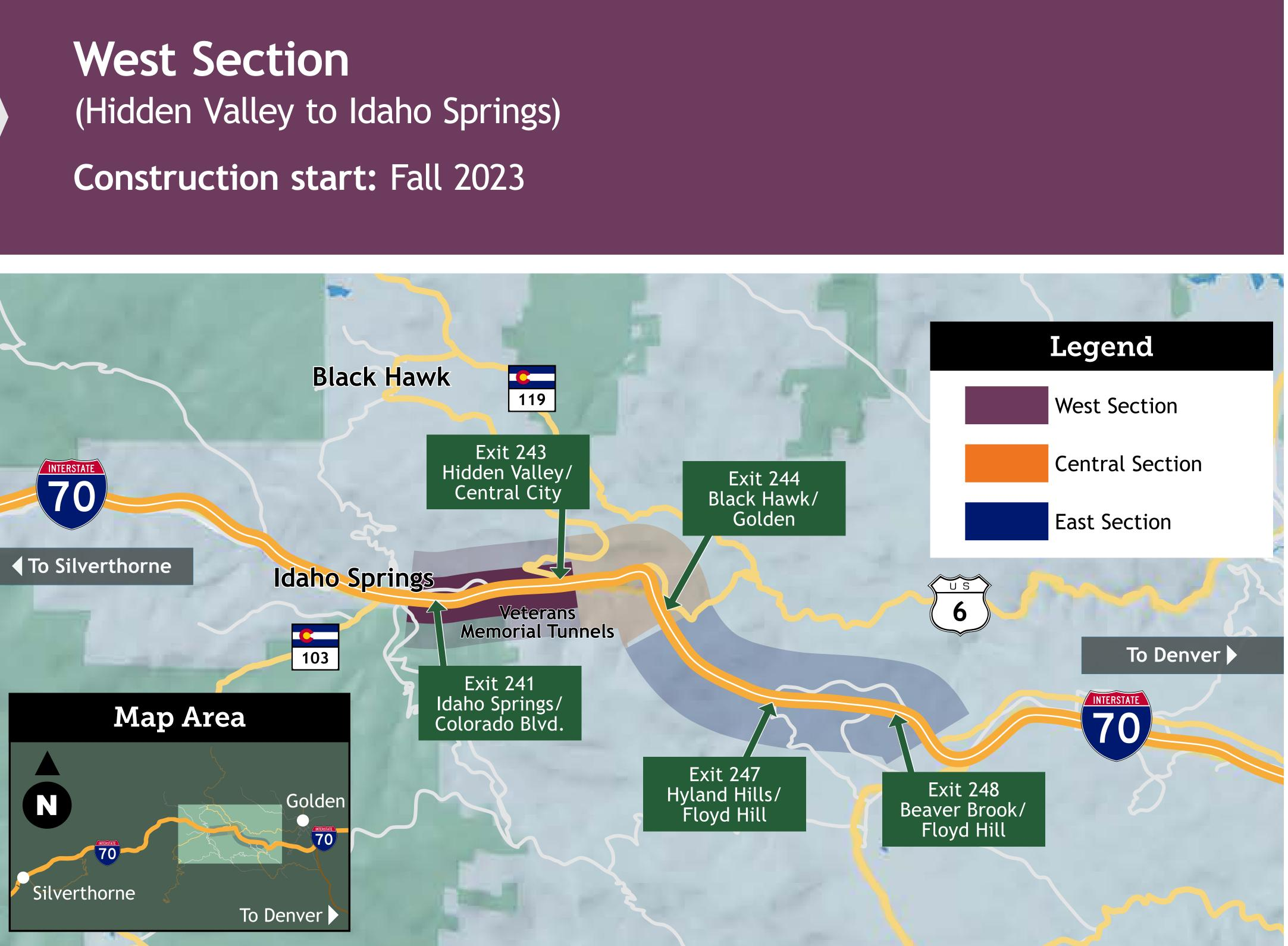
# East Section



## **Overview:**

- Construct the westbound I-70 Express Lane through the Veterans Memorial Tunnels to Idaho Springs/Colorado Blvd. (Exit 241).
- Straighten I-70 curves to improve safety and achieve a 55 mph design speed.
- Rebuild the bridges over Clear Creek, just west of Hidden Valley.
- Resurface/reconstruct the Clear Creek Greenway trail from the Hidden Valley interchange to the Veterans Memorial Tunnels.
- Install a noise wall east of Idaho Springs at Idaho Springs/Colorado Blvd. (Exit 241).
- Avoids impacts to County Road 314, which will remain open during construction.

# West Section **Construction start:** Fall 2023

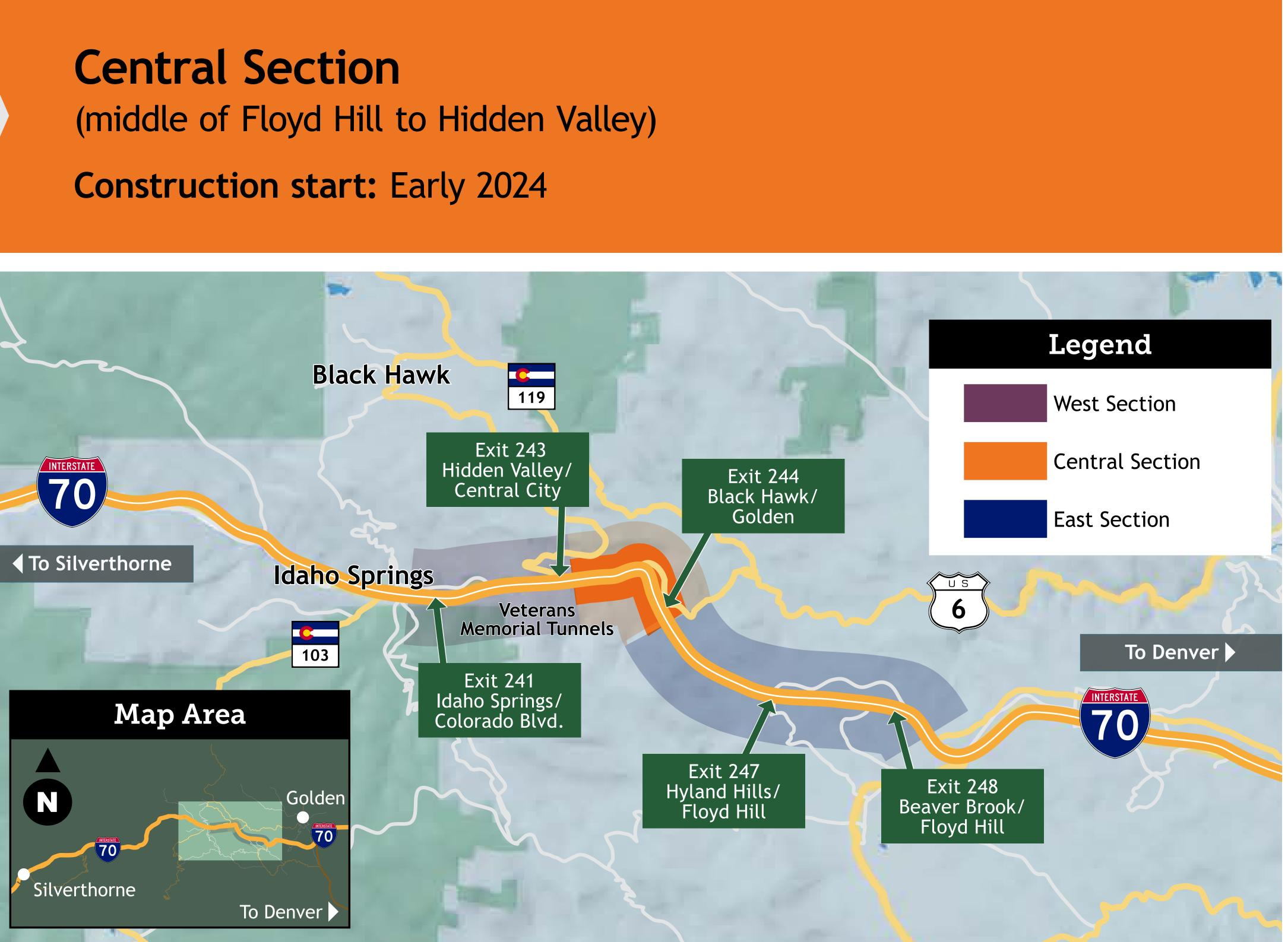


## West Section



## **Overview:**

- Complete construction of the westbound I-70 Express Lane.
- Elevate I-70 above Clear Creek Canyon.
- Straighten curves on I-70 to improve safety and achieve a 55 mph design speed.
- Construct a new on-ramp to eastbound I-70 from the bottom of Floyd Hill/US 6, which will connect to the new eastbound I-70 extended on-ramp for heavy commercial or slow-moving vehicles.
- Reconstruct the Clear Creek Greenway trail from the bottom of Floyd Hill to County Road 314.



# **Central Section**



## **Central Section Overview:**

- Improving access and operations at the I-70/US 6 interchange.
- Replace bridges at the bottom of Floyd Hill
- Construct a new frontage road connection between the US 6 and Hidden Valley/Centra City Parkway interchanges.

Rendering looking west at the bottom of Floyd Hill where the westbound lanes of I-70 will cross over the top of the eastbound lanes.



# **Central Section**



- Incorporate emergency pull offs as part of project phasing.
- Traffic stops during blasting/scaling.
- Temporary protection fences during rock excavation work.
- Partner with emergency response agencies for quick clearance of incidents.
- Limit points of interaction between construction and public traffic.
- Barrier separation between construction workers and motorists.
- Coordinate with rafting companies and trail users to maintain safe passage and access.
- Reduce speed limits.
- Coordinate with CDOT Courtesy Patrol.
- Provide accurate and timely information to motorists and residents through text alerts, e-blasts and social media posts.



# **CDOT Safety Efforts**





## Efforts to keep I-70 moving during construction include:

- Keeping all lanes and ramps open during peak traffic times.
- Ensuring lane closures are responsive to current traffic patterns.
- Innovating complex work above the roadway so it doesn't impede traffic.
- Building new roadway sections adjacent to current lanes to keep traffic moving.

Rendering looking to the north of I-70 over Sawmill Gulch just west of the bottom of Floyd Hill.

# Keeping I-70 Moving





## During construction, motorists can expect:

- Occasional traffic holds during rock blasting and rock scaling operations.
- Overnight lane closures.
- Temporary lane shifts.
- Periodic, temporary on- and off-ramp closures.
- Periodic, overnight detours in the I-70/US 6 interchange and short-term closures of I-70 for safety critical work.
- Temporary closures of the Clear Creek Greenway trail.

# General Traffic Impacts

Rendering looking to the north. The westbound lanes of I-70 are elevated above the eastbound lanes at the bottom of Floyd Hill.



## Make your trip along the I-70 mountain corridor easier:

- Carpool using TreadShare. Download the app and pair with a rider or driver to share the trip.
- Use regional transit. Take Bustang, Snowstang, Outrider or Pegasus along I-70 and use local transit options to get around.
- Change your peak travel time. Use the Gol70.com travel forecast to plan your trip and avoid traffic.







### Follow @goi70\_co on Instagram or Gol70.com on Facebook to learn more!


# **Explore Better Travel Options**






Sign up for text messaging service:

Text floydhill to 21000



Visit the project website: codot.gov/projects/i70floydhill



Leave a voicemail: 720-994-2368 (CDOT)



Check COtrip.org for real-time lane closures and traffic impacts.





For statewide transportation information: Follow @coloradodot Visit  $\bigcirc$ facebook.com/coloradodot on Instagram

# Stay Informed





## Subscribe to project email updates:



## Visit bit.ly/FloydHill (case-sensitive)



## Scroll down and click on the Alerts icon





Scroll down to the Construction Updates & News Releases section and select "Subscribe to Construction Updates"





### After entering your email address, scroll down to the list of projects under Denver Metro and check the box for I-70 Mountain Corridor | Floyd Hill to the Veterans **Memorial Tunnels**

Select the region that interests

### Server Metro

Adams County Curb Ramp Rer
Central 70   I-70 between Brigh
Eisenhower Johnson Memoria
Federal Boulevard Resurfacing
I-25 Douglas County Concrete
I-25 Dry Creek Ramp Improven
I-25 South Gap (Denver to Mon
I-70 & Harlan Street Bridge Rep
2 I-70 Mountain Corridor   Floyd
I-70 Wadsworth to Pecos Result
I-70 Westbound Peak-Period S
North I-25 Express Lanes
US 287 Adams County Signals

Northwest Colorado

Northeast Colorado

Southwest Colorado

Southeast Colorado

# Stay Informed

Construction Updates	
ou, then check any project list(s) to subscribe:	
	. ▼
noval & Replacement ton Boulevard and Chambers Road I Tunnel Infrastructure Repairs & Curb Ramp Replacement between I-70 & Colfax Avenue Rehabilitation hents ument) lacement & Interchange Safety Improvements Hill to the Veterans Memorial Tunnels rfacing houlder Lane	
& Ramps	
	Submit